

# India Meteorological Department (Ministry of Earth Sciences)

**BULLETIN NUMBER: 09 (AS/02/2021)** 

TIME OF ISSUE:1645 HOURS IST DATED: 01.10.20212

FROM: INDIA METEOROLOGICAL DEPARTMENT (FAX NO. 24643965/24699216/24623220)

TO: CONTROL ROOM, NDM, MINISTRY OF HOME AFFAIRS (FAX.NO. 23093750)

**CONTROL ROOM NDMA (FAX.NO. 26701729)** 

**CABINET SECRETARIAT (FAX.NO.23012284, 23018638)** 

PS TO HON'BLE MINISTER FOR S & T AND EARTH SCIENCES (FAX NO.23316745)

SECRETARY, MOES, (FAX NO. 24629777)

H.Q. (INTEGRATED DEFENCE STAFF AND CDS) (FAX NO. 23005137/23005147)

**DIRECTOR GENERAL, DOORDARSHAN (23385843)** 

**DIRECTOR GENERAL, AIR (23421105, 23421219)** 

**PIB MOES (FAX NO. 23389042)** 

**UNI (FAX NO. 23355841)** 

D.G. NATIONAL DISASTER RESPONSE FORCE (NDRF) (FAX NO. 26105912, 2436 3260)

**DIRECTOR, PUNCTUALITY, INDIAN RAILWAYS (FAX NO. 23388503)** 

CHIEF SECRETARY, MAHARASHTRA (FAX NO 022-22028594)

CHIEF SECRETARY, GUJARAT (FAX NO 079-23250305)

CHIEF SECRETARY, DAMAN, DIU, DADRA & NAGAR HAVELI (FAX NO 0260-2230775)

CHIEF SECRETARY, GOA (FAX NO 0832-2415201)

CHIEF SECRETARY, KARNATAKA (FAX NO 080-22258913)

CHIEF SECRETARY, KERALA (FAX NO 0471-2327176)

**ADMINISTRATOR, LAKSHADWEEP (FAX NO 0260-2230775)** 

#### Sub: Cyclonic Storm 'Shaheen' over central parts of north Arabian Sea

The **Cyclonic Storm 'Shaheen'** over central parts of north Arabian Sea moved west-northwestwards with a speed of about 12 kmph, during past 6 hours and lay centred at 1430 hrs IST of today, the 01<sup>st</sup> October, 2021 over central parts of north Arabian Sea, near latitude 23.2°N and longitude 64.2°E, about 520 km west-northwest of Devbhoomi Dwarka (Gujarat), 420 km east-southeast of Chabahar Port (Iran) and 590 km east-southeast of Muscat (Oman).

It is very likely to further intensify into a Severe Cyclonic Storm during the next 03 hours and move west-northwestwards skirting Makran coast during next 36 hours. Thereafter it is likely to re-curve west-southwestwards, move towards Oman coast across Gulf of Oman and weaken gradually.

The system is moving away from the Indian coast.

Forecast track and intensity are given in the following table:

Date/Time(IST)	Position	Maximum sustained surface	Category of cyclonic
	(Lat. ⁰N/ long. ºE)	wind speed (Kmph)	disturbance
01.10.21/1430	23.3/64.2	85-95 gusting to 105	Cyclonic Storm
01.10.21/1730	23.4/63.7	90-100 gusting to 110	Severe Cyclonic Storm
01.10.21/2330	23.6/63.1	100-110 gusting to 120	Severe Cyclonic Storm
02.10.21/0530	23.9/62.4	110-120 gusting to 130	Severe Cyclonic Storm
02.10.21/1130	24.1/61.7	110-120 gusting to 130	Severe Cyclonic Storm
02.10.21/2330	24.4/60.3	100-110 gusting to 120	Severe Cyclonic Storm
03.10.21/1130	24.4/58.9	90-100 gusting to 110	Cyclonic Storm
03.10.21/2330	24.0/57.5	80-90 gusting to 100	Cyclonic Storm
04.10.21/1130	23.6/56.6	50-60 gusting to 70	Deep Depression

#### Warnings:

### (i) Wind warning

- Gale wind speed reaching 85-95 kmph gusting to 105 kmph likely to prevail over northeast & adjoining northwest Arabian Sea during next 6 hours. It would gradually increase becoming 110 120 Kmph gusting to 130 Kmph over northwest Arabian Sea and adjoining Pakistan-Makran coasts from early hours of tomorrow till late night. It will gradually reduce becoming 90-100 Kmph gusting to 110 Kmph over northwest Arabian Sea and adjoining Gulf of Oman from 3<sup>rd</sup> forenoon and further reduce becoming 80-90 Kmph gusting to 100 Kmph from 4<sup>th</sup> October early morning and further reduce thereafter.
- Gale wind speed reaching 70-80 kmph gusting to 90 kmph likely to prevail over northeast Arabian Sea during next 24 hours. It would gradually reduce thereafter.
- Squally wind speed reaching 40-50 Kmph gusting to 60 Kmph likely to prevail along & off north Gujarat coast during next 12 hours.

## (ii) Sea condition

- Sea condition will be high over northeast & adjoining northwest Arabian Sea during next 12 hours. It would become high to very high over north Arabian Sea & along and off Pakistan-Makran Coasts from the evening of today till morning of 03<sup>rd</sup> October. It would improve gradually becoming high over northwest Arabian Sea & adjoining Gulf of Oman from 3<sup>rd</sup> October evening.
- Sea condition will be rough to very rough along & off north Gujarat coast during next 12 hours.

#### (iii) Fishermen Warning

- Fishermen are advised not to venture into north & adjoining central Arabian Sea, along & off Pakistan-Makran coasts and Gulf of Oman till 4<sup>th</sup> October morning.
- Fishermen are also advised not to venture into northeast Arabian Sea along & off north Gujarat coast during next 12 hours.

# (iv) EXPECTED IMPACT & ACTION SUGGESTED

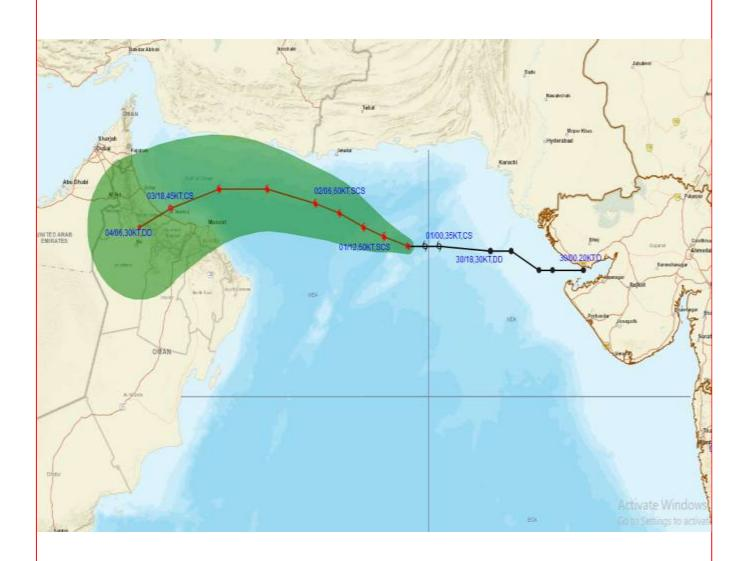
- As the system is moving away from the Indian coast, no further impact is likely over the Indian Mainland.
- However, Fishermen as well as Mariners are advised to avoid the Sea areas specified above.

The next bulletin will be issued at 2030 hrs IST of 1st October, 2021.

(Sunitha Devi. S) Scientist-F, RSMC, New Delhi



# OBSERVED AND FORECAST TRACK ALONGWITH CONE OF UNCERTAINTY OF CYCLONIC STORM "SHAHEEN" OVER NORTHEAST ARABIAN SEA BASED ON 0600 **UTC OF 1ST OCTOBER, 2021**



DATE/TIME IN UTC IST=UTC + 0530

L: LOW PRESSURE AREA

WML: WELL MARKED LOW PRESSURE AREA


D: DEPRESSION (17-27 KT)

DD: DEEP DEPRESSION (28-33 KT) CS: CYCLONIC STORM (34-47 KT) SCS: SEVERE CYCLONIC STORM (48-63KT)

VSCS: VERY SEVERE CYCLONIC STORM (64-89 KT)

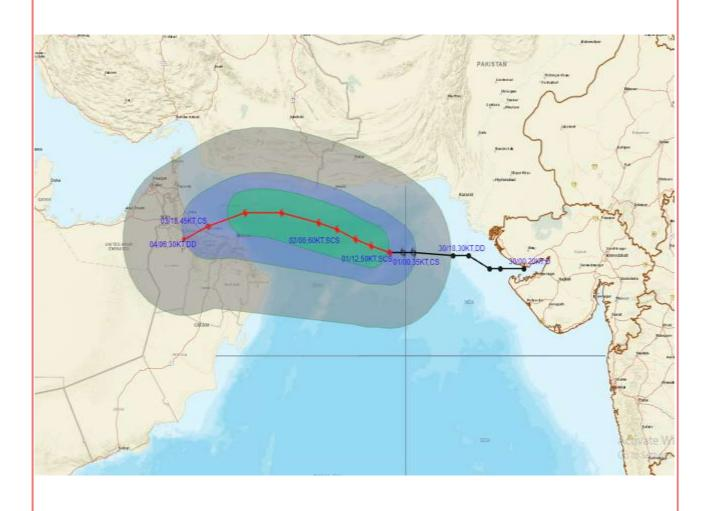
ESCS: EXTREMELY SEVERE CYCLONIC STORM (90-119 KT)

SuCS: SUPER CYCLONIC STORM (≥ 120 KT)





OBSERVED AND FORECAST TRACK ALONGWITH QUADRANT WIND DISTRIBUTION OF CYCLONIC STORM "SHAHEEN" OVER NORTHEAST ARABIAN SEA BASED ON 0600 UTC OF 1ST OCTOBER, 2021



DATE/TIME IN UTC IST=UTC + 0530

L: LOW PRESSURE AREA

WML: WELL MARKED LOW PRESSURE AREA

D: DEPRESSION (17-27 KT)
DD: DEEP DEPRESSION (28-33 KT)
CS: CYCLONIC STORM (34-47 KT)
SCS: SEVERE CYCLONIC STORM (48-63KT)

VSCS: VERY SEVERE CYCLONIC STORM (48-63KT)

ESCS: EXTREMELY SEVERE CYCLONIC STORM (90-119 KT)

SuCS: SUPER CYCLONIC STORM @ 120 KT)

LESS THAN 34 KT

6 34.47 KT 6 ≥ 48 KT

OBSERVED TRACK
FORECAST TRACK
CONE OF UNCERTAINTY

AREA OF MAXIMUM SUSTAINED WIND SPEED:

28-33 KT (52-61 KMPH) 34-49 KT (62-91 KMPH)

50.63 KT (92.117 KMPH) ≥ 64 KT (≥118 KMPH)

IMPACI OVER THE	MPACT OVER THE S	SEA
-----------------	------------------	-----

MSW (knot/kmph)	Impact	Action
28-33 (52-61)	Very rough seas	Total suspension of fishing operations
34-49 (62-91)	High to very high seas	Total suspension of fishing operations
50-63 (92-117)	Very high seas	Total suspension of fishing operations
≥ 64 (≥118)	Phenomenal	Total suspension of fishing operations



